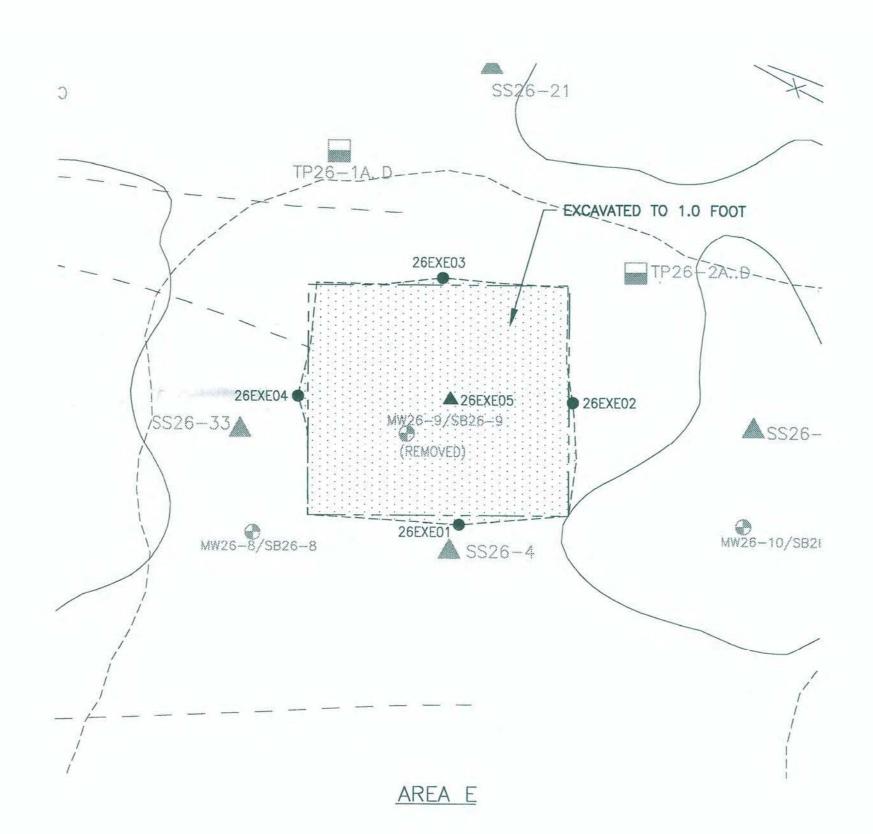
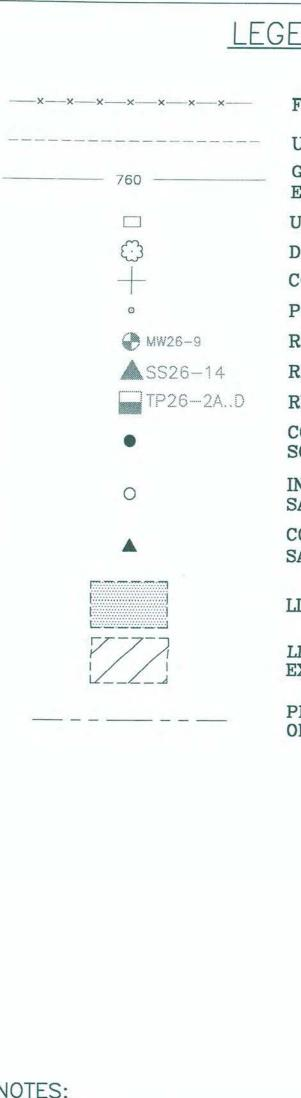


AREA D





## LEGEND

## FENCE

UNPAVED ROAD GROUND SURFACE ELEVATION CONTOUR UTILITY BOX DECIDOUS TREE COORD. GRID (250' GRID) POLE RI/ES1 MONITORING WELL RI/ESI SOIL BORING RI/ESI TEST PIT CONFIRMATORY PERIMETER SOIL SAMPLE LOCATION INTERIM PERIMETER SOIL SAMPLE LOCATION CONFIRMATORY FLOOR SOIL SAMPLE LOCATION (REMOVED) LIMIT OF INITIAL EXCAVATION LIMIT OF ADDITIONAL EXCAVATION

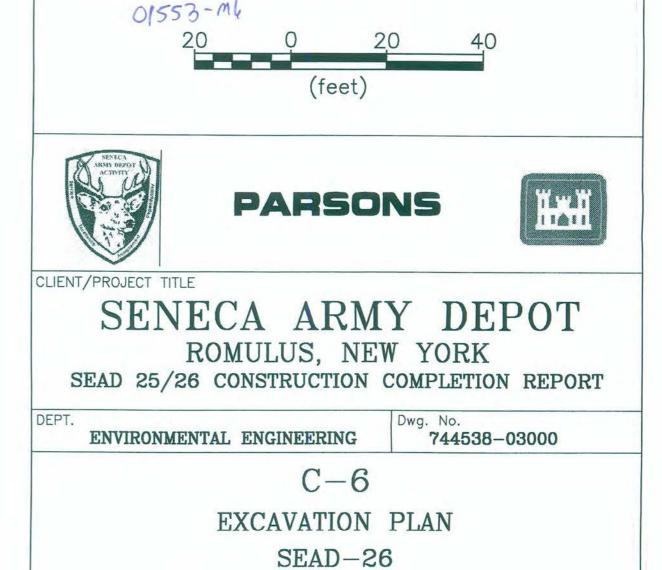
## PROPOSED LIMIT OF EXCAVATION

NOTES:

SCALE

AS SHOWN

- 1. TOPOGRAPHY BASED ON AERIAL SURVEY BY:
- LOCKWOOD SURVEY 36 KARLAN DRIVE ROCHESTER NEW YORK
- 2. HORIZONTAL DATUM IS BASED ON NAD83 PER SENECA ARMY DEPOT SEAD 26A MONUMENTS SURVEY CONTROL COORDINATES DATED 1994.
- 3. VERTICAL DATUM IS BASED ON NAD88.
- 4. EACH AREA WAS EXCAVATED TO A DEPTH OF 1 FOOT.
- 5. EXCAVATED MATERIALS WERE DIRECTLY LOADED INTO DUMP TRUCKS AND TRANSPORTED TO ONTARIO COUNTY LANDFILL BY EARTHWATCH.
- 6. EDGES OF THE EXCAVATED AREA WERE SMOOTHED TO PREVENT TRIP HAZARDS. NO EXCESS MATERIAL WAS MOVED OR HANDLED AT THE SITE.
- 7. THE INTERIM SAMPLE 26EXA01 FAILED TO MEET THE CLEANUP GOALS, AND THE SOIL AROUND THE INTERIM SAMPLE WAS EXCAVATED TO A DEPTH OF 1 FOOT. THE SOIL FROM WHICH THE INTERIM SAMPLE WAS COLLECTED HAS BEEN REMOVED FROM THE SITE AND IS NOT CHARACTERISTIC OF CURRENT SITE CONDITIONS.
- 8. DEBRIS, SUCH AS CONTAINERS, VEHICLES, AND SCRAP METAL, WERE REMOVED FROM THE SITE BY THE CONTRACTOR.



FEBRUARY 2006

REV